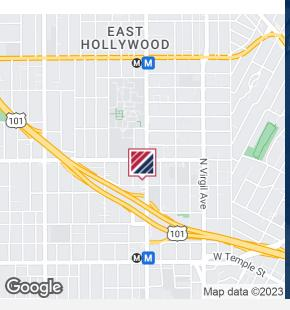


607

N. VERMONT AVE. LOS ANGELES | CA



FOR LEASE

FLEX SPACE









PROPERTY HIGHLIGHTS

- LOCATED OFF FREEWAY ON/OFF RAMP
- FENCED YARD WITH PARKING
- HIGH TRAFFIC STREET
- EXCELLENT FOR FLEX USE
- BUILDING IS AIR CONDITIONED

FOR MORE INFORMATION PLEASE CONTACT:

DAVID FREITAG
EXECUTIVE VICE PRESIDENT
P: 213.270.2235 | M: 310.413.9390

david.freitag@daumcommercial.com CADRE #00855673 DAVID MUIR EXECUTIVE VICE PRESIDENT P: 213.270.2244

david.muir@daumcommercial.com CADRE #01210653 RYAN JUDD ASSOCIATE

P: 213.270.2220 | M: 214.929.6643

rjudd@daumcommercial.com CADRE #01992275 LINDSAY PARK ASSOCIATE

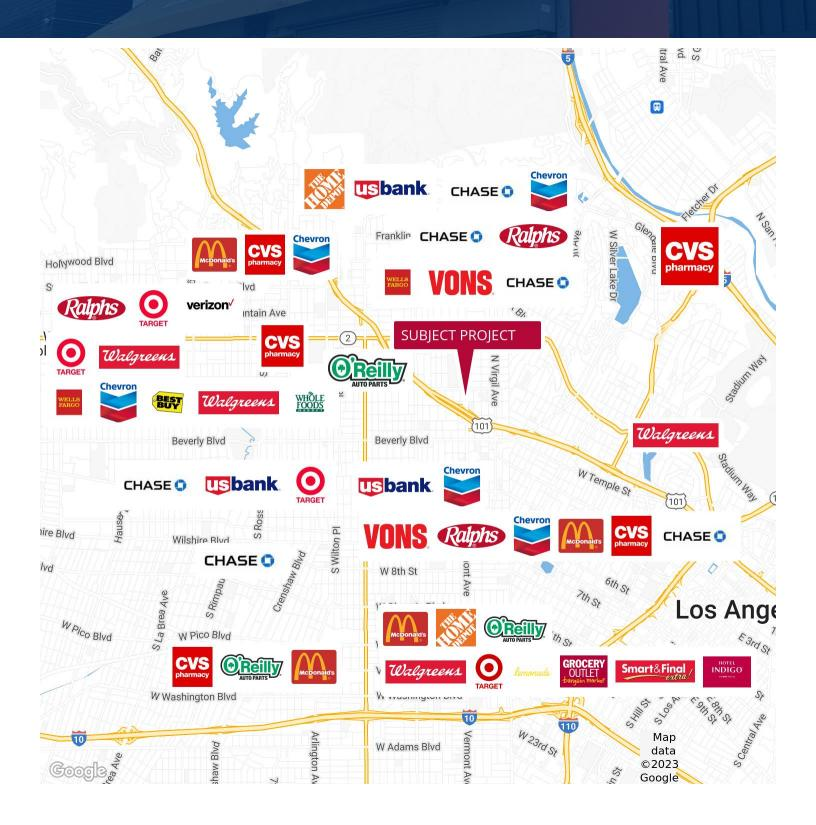
P: 213.270.2223 | M: 213.222.5499

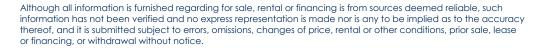
lpark@daumcommercial.com CADRE #02178941

Although all information is furnished regarding for sale, rental or financing is from sources deemed reliable, such information has not been verified and no express representation is made nor is any to be implied as to the accuracy thereof, and it is submitted subject to errors, omissions, changes of price, rental or other conditions, prior sale, lease or financing, or withdrawal without notice.

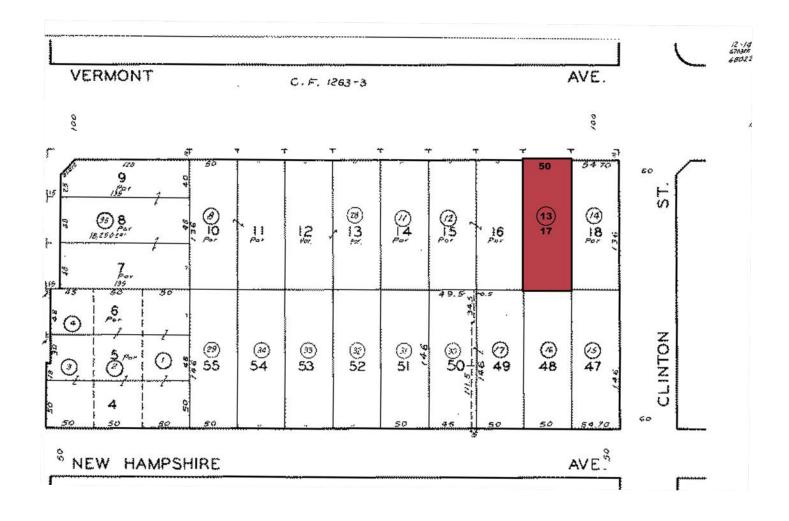


FLEX SPACE










FLEX SPACE



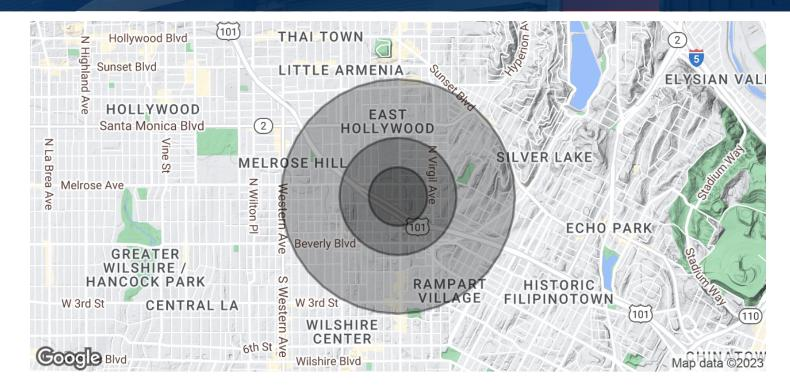






Although all information is furnished regarding for sale, rental or financing is from sources deemed reliable, such information has not been verified and no express representation is made nor is any to be implied as to the accuracy thereof, and it is submitted subject to errors, omissions, changes of price, rental or other conditions, prior sale, lease or financing, or withdrawal without notice.





DEMOGRAPHICS

HOUSEHOLDS & INCOME	0.25 MILES	0.5 MILES	1 MILE
Total households	1,466	6,870	31,409
# of persons per HH	3.2	3.1	2.8
Average HH income	\$44,354	\$43,343	\$46,542
Average house value	\$625,588	\$624,056	\$627,566

^{*} Demographic data derived from 2020 ACS - US Census

TRAFFIC COUNT

COLLECTION STREET	CROSS STREET	TRAFFIC VOLUME	COUNT YEAR	DISTANCE FROM PROPERTY
N Vermont Ave	Clinton St N	51,689	2022	0.04 mi
N Vermont Ave	Melrose Ave N	41,126	2022	0.06 mi
Clinton St	N New Hampshire Ave E	2,737	2022	0.08 mi
Melrose Ave	N New Hampshire Ave W	16,911	2022	0.11 mi

^{*} Enter Traffic Count Disclaimer Here

