

800

E 9TH STREET LOS ANGELES | CA



FOR SALE OR LEASE

INDUSTRIAL PROPERTY









PROPERTY HIGHLIGHTS

- Includes 920 Towne Avenue
- 2 Story, 2,000 Lb Elevator
- 34 Car Parking
- Heavy Electrical Power (Verify)
- Power: 800 Amps, 3 Phase

- Latin Food Products District
- Fully Air Conditioned
- Adjacent Parking Lot Also Available For Lease & Sale
- Submit All Offers

FOR MORE INFORMATION PLEASE CONTACT:

KAM ELGHANIAN

VICE PRESIDENT P: 213.820.1686

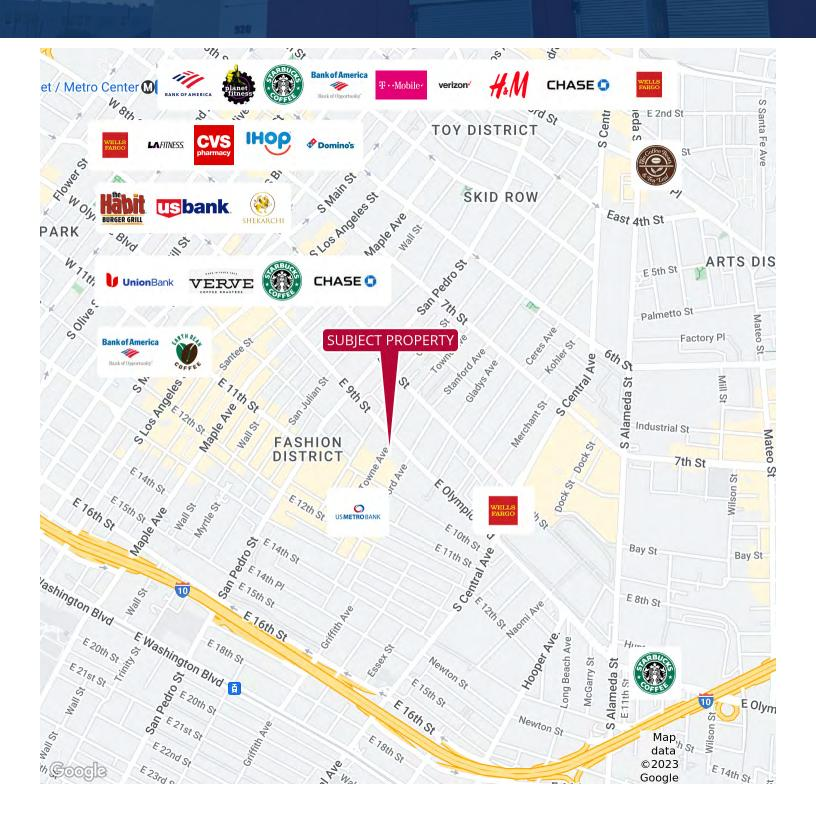
kamelghanian@aol.com CADRE #01044538

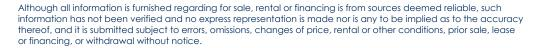
Although all information is furnished regarding for sale, rental or financing is from sources deemed reliable, such information has not been verified and no express representation is made nor is any to be implied as to the accuracy thereof, and it is submitted subject to errors, omissions, changes of price, rental or other conditions, prior sale, lease or financing, or withdrawal without notice.



FOR SALE OR LEASE

INDUSTRIAL PROPERTY








800 E 9TH STREET LOS ANGELES | CA

FOR SALE OR LEASE

INDUSTRIAL PROPERTY

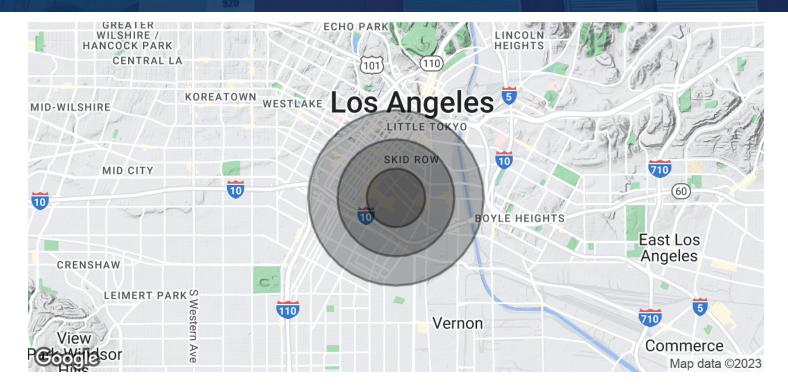




Although all information is furnished regarding for sale, rental or financing is from sources deemed reliable, such information has not been verified and no express representation is made nor is any to be implied as to the accuracy thereof, and it is submitted subject to errors, omissions, changes of price, rental or other conditions, prior sale, lease or financing, or withdrawal without notice.



INDUSTRIAL PROPERTY



DEMOGRAPHICS

| HOUSEHOLDS & INCOME | 0.5 MILES | 1 MILE | 1.5 MILES |
|---------------------|-----------|-----------|-----------|
| Total households | 1,733 | 21,412 | 38,616 |
| # of persons per HH | 1.7 | 1.6 | 1.8 |
| Average HH income | \$55,106 | \$59,944 | \$66,477 |
| Average house value | \$656,190 | \$332,445 | \$424,515 |

 $^{^{*}}$ Demographic data derived from 2020 ACS - US Census

TRAFFIC COUNT

| COLLECTION STREET | CROSS STREET | TRAFFIC VOLUME | LAST MEASURED | DISTANCE FROM PROPERTY |
|-------------------|-----------------|----------------|---------------|------------------------|
| Towne Ave | E 10th St SW | 3,499 | 2022 | 0.03 mi |
| E 9th St | Stanford Ave SE | 19,322 | 2022 | 0.04 mi |
| E 10th St | Stanford Ave SE | 3,757 | 2022 | 0.07 mi |
| Crocker St | Stanford Ave SE | 6,119 | 2022 | 0.08 mi |

^{*} Traffic Count data derived from CoStar

