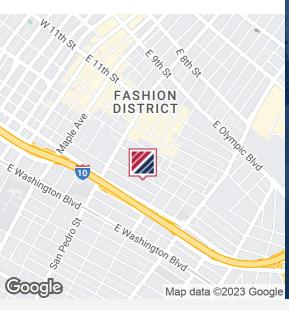


796

E 14TH PLACE LOS ANGELES | CA



FOR LEASE

INDUSTRIAL PROPERTY









PROPERTY HIGHLIGHTS

- High Clear Ceiling (18')
- 5,030 SF Lot

- Gated Parking
- Skylights
- Oversized Loading Door 14'H x 12' W 200 Amps, 120/480 Volts, 3 Phase, 4 Wire

FOR MORE INFORMATION PLEASE CONTACT:

KAM ELGHANIAN

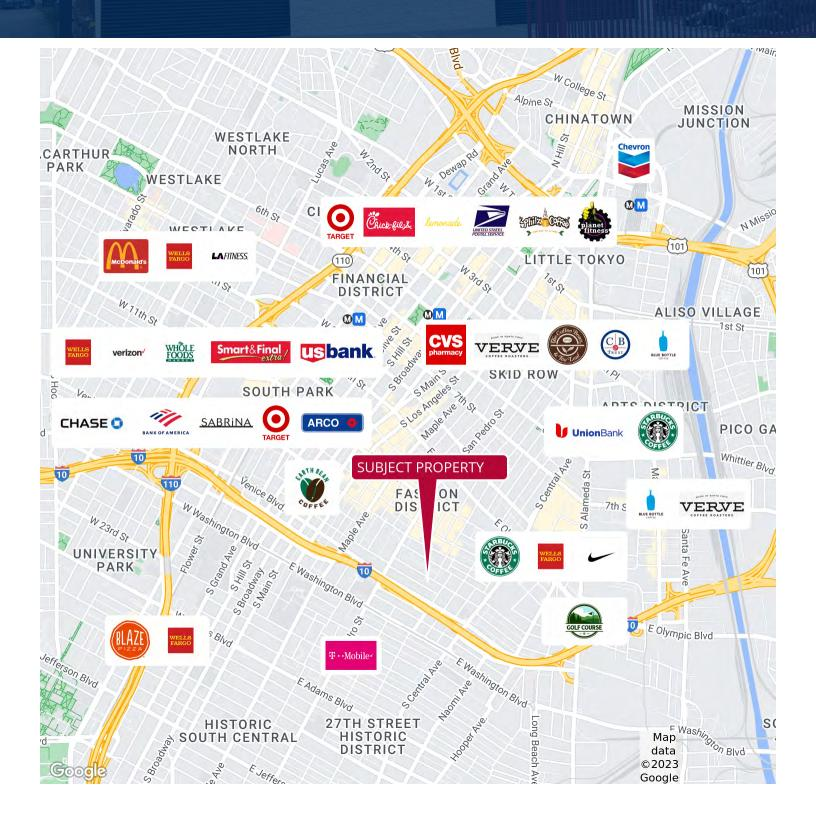
VICE PRESIDENT P: 213.820.1686

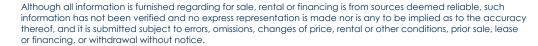
kamelghanian@aol.com CADRE #01044538

Although all information is furnished regarding for sale, rental or financing is from sources deemed reliable, such information has not been verified and no express representation is made nor is any to be implied as to the accuracy thereof, and it is submitted subject to errors, omissions, changes of price, rental or other conditions, prior sale, lease or financing, or withdrawal without notice.




FOR LEASE INDUSTRIAL PROPERTY








FOR LEASE INDUSTRIAL PROPERTY

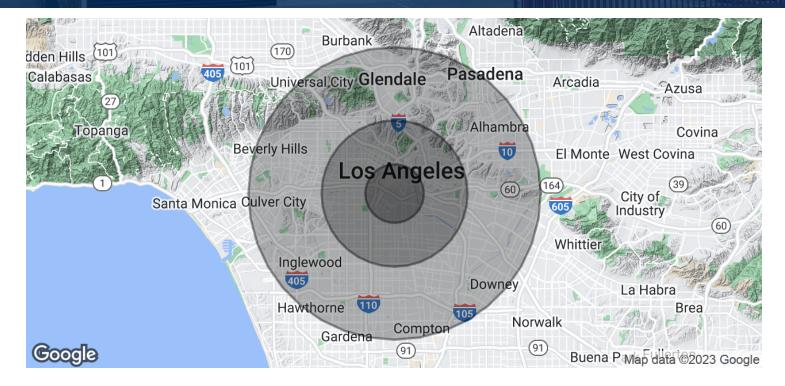






Although all information is furnished regarding for sale, rental or financing is from sources deemed reliable, such information has not been verified and no express representation is made nor is any to be implied as to the accuracy thereof, and it is submitted subject to errors, omissions, changes of price, rental or other conditions, prior sale, lease or financing, or withdrawal without notice.





DEMOGRAPHICS

HOUSEHOLDS & INCOME	2 MILES	5 MILES	10 MILES
Total households	184	1	3
# of persons per HH	2.5	3.1	2.9
Average HH income	\$76	\$67	\$85
Average house value	\$672	\$618	\$700

 $^{^{\}ast}$ Demographic data derived from 2020 ACS - US Census

TRAFFIC COUNT

COLLECTION STREET				TRAFFIC VOLUME
E 14th St	Griffith Ave SE	6,023	2022	0.12 mi
I- 10	Griffith Ave SE	300,526	2022	0.12 mi
Stanford Ave	E 14th St SW	5,216	2022	0.13 mi
E 14th St	S San Pedro St NW	3,968	2022	0.13 mi

^{*} Traffic Count data derived from CoStar

