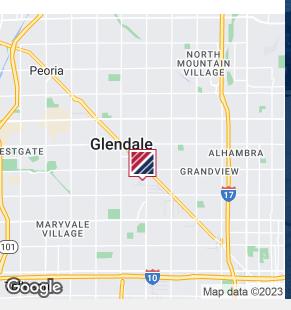


5210

W MISSOURI AVE GLENDALE | AZ



## FOR SALE

INDUSTRIAL PROPERTY WITH YARD









### PROPERTY HIGHLIGHTS

- Secured Gated Yard
- 600 Amps Power
- Masonry Construction
- Zoned Heavy Industrial
- Opportunity Zone

FOR MORE INFORMATION PLEASE CONTACT:

**CARTER WILSON, CCIM VICE PRESIDENT** P: 602.575.2328 | M: 480.225.1992 carter.wilson@daumcommercial.com DAVID WILSON, SIOR, CCIM **EXECUTIVE VP / PRINCIPAL** P: 602.575.2306 | M: 602.284.2999

david.wilson@daumcommercial.com

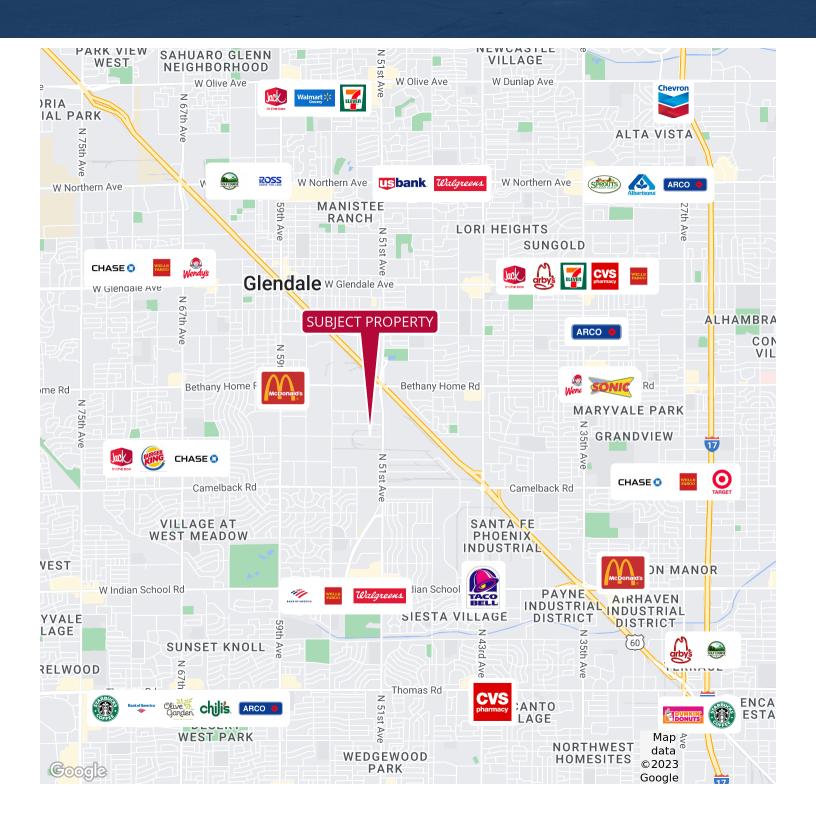
**JERRY HILLERY VICE PRESIDENT** P: 602.575.2313 | M: 602.524.0487 jerry.hillery@daumcommercial.com

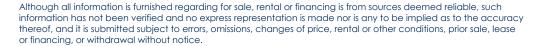
Although all information is furnished regarding for sale, rental or financing is from sources deemed reliable, such information has not been verified and no express representation is made nor is any to be implied as to the accuracy thereof, and it is submitted subject to errors, omissions, changes of price, rental or other conditions, prior sale, lease or financing, or withdrawal without notice.



### 5210 W MISSOURI AVE GLENDALE | AZ

# FOR SALE INDUSTRIAL PROPERTY WITH YARD









# FOR SALE INDUSTRIAL PROPERTY WITH YARD








Although all information is furnished regarding for sale, rental or financing is from sources deemed reliable, such information has not been verified and no express representation is made nor is any to be implied as to the accuracy thereof, and it is submitted subject to errors, omissions, changes of price, rental or other conditions, prior sale, lease or financing, or withdrawal without notice.





#### **DEMOGRAPHICS**

POPULATION	1 MILE	3 MILES	5 MILES
Total population	19,893	235,811	579,826
Median age	26.3	30.0	30.7
Median age (Male)	25.3	29.5	30.2
Median age (Female)	27.2	30.3	31.4

<sup>\*</sup> Demographic data derived from 2020 ACS - US Census

#### TRAFFIC COUNT

COLLECTION STREET	CROSS STREET	TRAFFIC VOLUME	COUNT YEAR	DISTANCE FROM PROPERTY
N 51st Ave	W Colter St S	22,831	2022	0.22 mi
N 51st Ave	W Bethany Home Rd N	22,177	2022	0.38 mi
W Bethany Home Rd	52nd Ave E	24,127	2022	0.48 mi
W Camelback Rd	N 51st Ave E	25,814	2022	0.53 mi

<sup>\*</sup> Traffic count data derived from CoStar

