

±11,858 SF INDUSTRIAL PROPERTY | FOR LEASE AND FOR SALE

PROPERTY HIGHLIGHTS



AMPLE PARKING



LOCATED BETWEEN VERNON & CENTRAL LA



COVENIENT ACCESS TO THE 10 FWY


FOR MORE INFORMATION PLEASE CONTACT:

MOON LIM

P: 213.308.2056 mlim@daumcommercial.com CADRE #01903050



D/AQ Corp. #01129558. Maps Courtesy ©Google & ©Microsoft. Although all information is furnished regarding for sale, rental or financing is from sources deemed reliable, such information has not been verified and no express representation is made nor is any to be implied as to the accuracy thereof, and it is submitted subject to errors, omissions, changes of price, rental or other conditions, prior sale, lease or financing, or withdrawal without notice.



ABOUT THE PROPERTY



11,858 SF Building



16,276 SF Lot Size



2,000 SF Office Space



200 Amp, 240V, 3Phase **Power**



14 Parking Spaces



14' Clear Height



2 Grade Level Doors




Office HVAC: Heat & AC



4 Restrooms











LOCATION





3.5 MILES FROM DOWNTOWN LOS ANGELES



LOS ANGELES INTERNATIONAL AIRPORT 20 MIN | 16.3 MI

LONG BEACH-DAUGHERTY FIELD AIRPORT 25 MIN | 22 MI



METRO TRANSIT CENTER LOS ANGELES 13 MIN | 0.5 MI

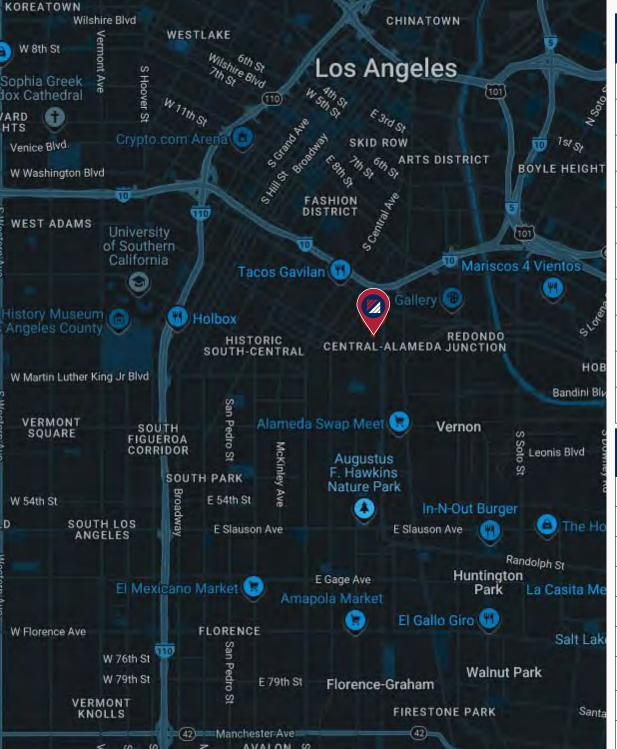






*NOT TO SCALE





TRAFFIC COUNTS					
Collection Street	Cross Street	Traffic Volume	Count Year	Dist. from Property	
Nevin Ave	E 25th St SW	3,104	2022	0.09 mi	
E 24th St	Nevin Ave W	4,568	2022	0.10 mi	
E Long Beach Ave	E 23rd St S	10,808	2022	0.12 mi	
E Long Beach Ave	E 22nd St S	9,919	2022	0.12 mi	
E Long Beach Ave	E 24th St S	10,792	2022	0.14 mi	
E Long Beach Ave	E 24th St N	9,475	2022	0.17 mi	
Nevin Ave	E Adams Blvd SW	5,035	2022	0.17 mi	
E Long Beach Ave	E 20th St N	12,016	2022	0.18 mi	
E 20th St	Long Beach Ave W E	1,860	2022	0.18 mi	
E 24th St	E Long Beach Ave W	5,440	2022	0.20 mi	

DEMOGRAPHICS					
	3 Mile	5 Miles	10 Miles		
2020 Population	408,908	1,292,922	3,680,626		
2024 Population	378,897	1,207,526	3,507,644		
2029 Population Projection	363,971	1,161,643	3,388,856		
2020 Households	126,454	403,277	870,482		
2024 Households	120,851	173,209	1,256,913		
2029 Household Projection	55,962	380,627	1,204,162		
Total Specified Consumer Spending (\$)	\$3.2B	\$10.2B	\$36.9B		
Avg Household Income	\$71,404	\$69,450	\$89,650		
Median Household Income	\$46,991	\$49,999	\$64,984		



±11,858 SF INDUSTRIAL PROPERTY | FOR LEASE AND FOR SALE



FOR MORE INFORMATION PLEASE CONTACT:

MOON LIM

P: 213.308.2056 mlim@daumcommercial.com CADRE #01903050



D/AQ Corp. #01129558. Maps Courtesy ©Google & ©Microsoft. Although all information is furnished regarding for sale, rental or financing is from sources deemed reliable, such information has not been verified and no express representation is made nor is any to be implied as to the accuracy thereof, and it is submitted subject to errors, omissions, changes of price, rental or other conditions, prior sale, lease or financing, or withdrawal without notice.